

United States Department of the Interior

NATIONAL PARK SERVICE 1849 C Street, N.W. Washington, D.C. 20240

The attached property, the North Fork of the Yachats Bridge in Lincoln County, OREGON, reference number 79002108, and part of the Oregon Covered Bridges Thematic Resource, was listed in the National Register of Historic Places by the Keeper of the National Register on 11/29/1979, as evidenced by the FEDERAL REGISTER/WEEKLY LIST Vol. 45 number 54, notice of Tuesday, March 18, 1980, page 17475. The attached nomination form is a copy of the original documentation provided to the Keeper at the time of listing.

onal Register of Historic Places Keeper of the Nati

2.2-10

Date

THEMATIC GROUP NOMINATION OR_ JN COVERED BRIDGES

County Lincoln			
Stream or RiverNorth Fork Ya	achats		
Location North Fork Yachats		ith Yachats River Road d ca. 9 miles NE of chats.	
Zone 10 E422765 N	14906530 Tidewater Quadrangle	2	
Acreage and Boundary Descriptio	n Full width of road right-of-way	/	
for the distance betw	een abutments and ten feet additio	onal	
at either end, contai	ning in all approximately 3720 squ	are feet.	
Present Owner Lincoln Count	y Board of Commissioners		
Lincoln Count	y Courthouse		
Newport, OR	97365		
Date of Construction 1938			
Description of Bridge			
Length of span	42 feet		
Truss type	Queenpost truss	· · · · · · · · · · · · · · · · · · ·	
Cladding	Board and batten, battered sid		
Roofing	Shingled gable roof	buttresses	
•	Wood	· .	


The bridge is among the shorter covered spans in the state. The County's construction contract was awarded to Otis Hamer.

Legal description is included in the appropriate County Road Department right-of-way files and County Deed Records.

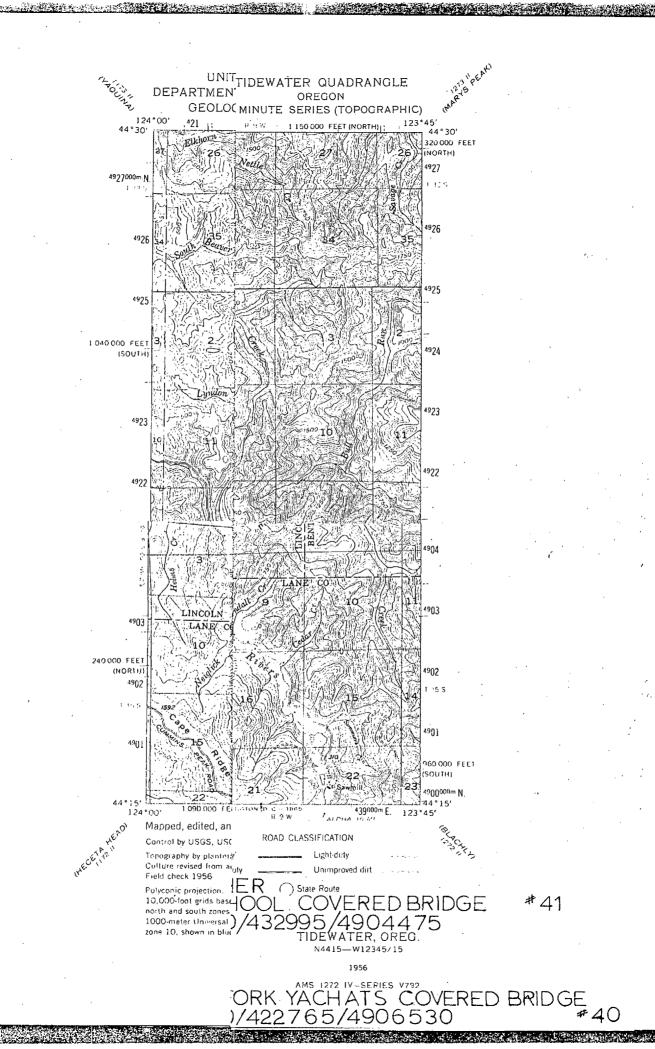
Information based on following sources: Statewide Inventory Form prepared by Stephen Dow Beckham, 1976. Typescript on Oregon Covered Bridges by Nick and Bill Cockrell, 1977.

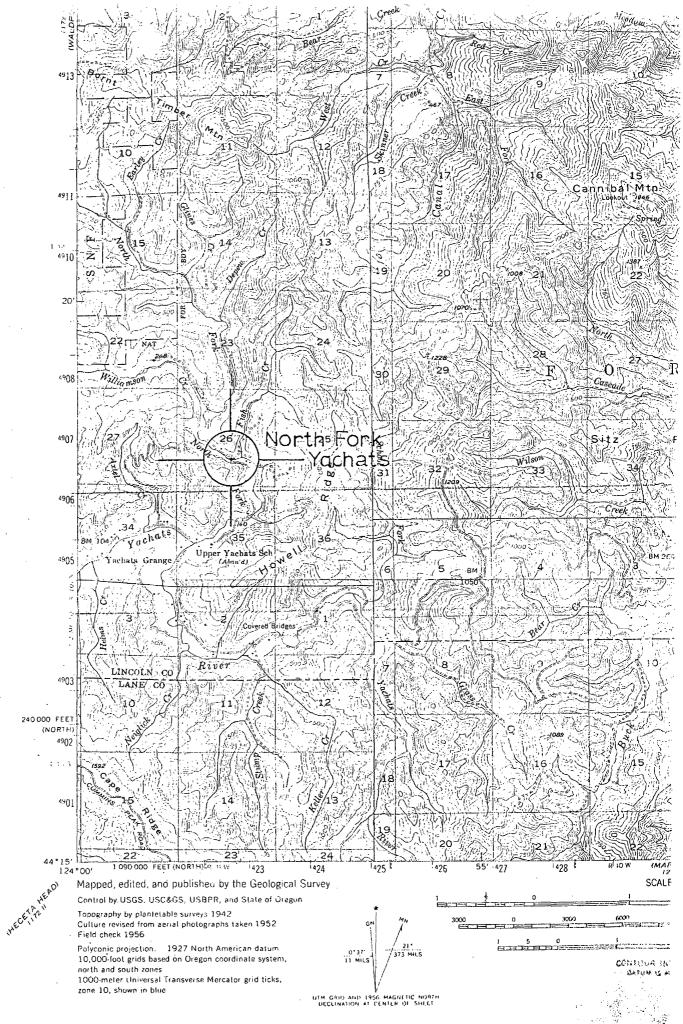
Bridge Index No. 40 North Fork Yachats Covered Bridge Vicinity of Yachats Lincoln County, Oregon South East Elevation

> Stephen Dow BEckham Photo, 1976 History Department Lewis and Clark College 615 SW Palantine Hill Road Portland, OR 97219



and the second second





FOR SALE DE U.S. OF D. SERVER ADDRESS MEANS

 $w \in \mathcal{O}$

North Fork of the Ye hats Bridge Stream: N. Fork of the Yachats R. Built: 1938 World Guide No.: 37-21-08

T145 11 26 Truss: Queenpost Length: 42 feet

#40

The rustic covered bridge spanning the North Fork of the Yachats cost the county just \$1500 when built in 1938, and today, is one of the shortest covered spans in the state. This wooden bridge is the last covered span constructed by veteran bridge builder, Otis Hamer. Located just seven miles from the salt water of the Pacific Ocean, this trim little bridge is one of the few to escape the "graffiti-artists" so common in many of the other covered bridges. Warnings nailed on the ends of the bridge tell of a long-forgotten regulation, "No Cleated Tractors".

Although this cueenpost design appears in excellent condition, the county has put a load limit for its passengers at 8 tons. Most of the siding has been replaced in recent years, and the structure appears able to enjoy many more years of service. As with other county spans, hand-split pilings support the bridge.

The nearby community was established in 1880 as Ocean View, and was later changed to Yachats in 1916 in honor of a local tribe of Indians. The name "Yachats," according to the Indians means, "At the foot of the mountain," an appropriate nomenclature for both the bridge and community.

To get there: From Yachats, go east on Yachats River Road approximately seven miles. After crossing a cement bridge, turn left, and travel about 2 miles on this road to the bridge site.

SAUCELINE TRANST MARKET VERSENCE	1.		
		N.N.2.	
	18 8 8 3 4	the Table 1	
		1.11.1.1	
		21.321	
		14 th 1 th 1	
	1.6.	Sec. 10.	
	1 5.		
A A A A A A A A A A A A A A A A A A A		5657 A.L.	
Share Name V		139 SE 24	
	A 6 6 1		
	10 A 10	Sec. 18	
		は、11月日 - 11月日	
	1. 1. 1. 1. 1. 1. 1. 1. 1. 1. 1. 1. 1. 1	81.3 ALT 18	
	1.10	Sec. 19:2	
()) () () () () () () () () () () () ()		接着轻的 了。	
N . N . 1919	S. S. S.	行行によって	
	341 h		
	10.00	K. (4)	
	5 N /	1 m	
		la 4	•
		4-7	
- contraction of the second			
		,	
- 5,227 - 7		• •	
in the second			
and the second se	A 3.5 19		
	N 1 5 56		
	1 1 1 1 1 1 1 1 1 1 1 1 1 1 1 1 1 1 1		
		18 S. I. C. M.	
		and the second second	
	63. 5		
a for the second second		A	
		447	
	مبترك ساعرت الطالعين	17 Miles (5, 7	

	State Parks, Sa	alem, 97310
County	Lincoln	# 40
Theme	6-A	
Name (Common)	North Fork Y	achats Bridge
(Historic)	(Same)	
Address 9 mi Yachats Rive and go 2 mil	r Road to cement	nats (7 miles up t bridge, turn le
Present Owner	Lincoln Count	ý
(Address)		-
Original Use_	Bridge	
Date of Const	ruction 1938	

rnysical description of property and statement of historical significance:

This bridge, built in 1938 for \$1,500, is the newest covered bridge in Lincoln County. It is made with Queenpost Truss construction and is 42 feet long. It has a board and batten exterior, flared at the base, and a shingled, gable roof. The bridge is open to traffic. This bridge is located near the end of a **dead end road** on the North Fork of the Yachats River. The location is at the base of a hillside. The bridge is shaded by a dense growth of trees on the hill and the nearby riverbank.

	Continue back if necessary
Recorded by Stephen Dow Beckham Date 7 Apr. 1976 Sources Cons	ulted:
Please enclose map Township 14 S Range 1 W Section 26	x. <u>A Guide to the Covered Bridges</u> coln County (n.p.: The Author, 197
	or)

Sources:

.

Allyn, Stan. "Bridges 'cover' a lot of Areas," <u>Capital Journal</u>, Feb. 17, 1973, (sec. 4, p. 1, photo).