	Form 10-300 (July 1969)		STATES DEPARTMENT OF THE INTERIOR NATIONAL PARK SERVICE L REGISTER OF HISTORIC PLACES NTORY – NOMINATION FORM entries – complete applicable sections)				Ī	oregon]				
							CES	COUNTY: Clatsop FOR NPS USE ONLY ENTRY NUMBER 7/1,9.41.0005 9/22/11									
	1. NAME	(Type all e					ons)										
•	Сомма	ON:	For	t Stevens							2	_					
	AN D/ C	OR HISTORIC:		t Stevens N	lilita	ry Res	erva	tion		XXX	ell.	Ì					
	2. LOCA	TION								, [•] /(2 121					
			Fort Stevens State Park					a Right For									
	CITY	DR TOWN:	Rou	Route 1, Box 173, Hammond				K K J J J					-				
	STATE		0re			CODE	COUN	NTY:	Clatsop	281	TI		07				
	3. CLASS	CLASSIFICATION CATEGORY										CESSIBL	ESSIBLE				
N N		(Check One)	OWNERSHIP				STATUS TO THE PUBL										
TIOI	Di XXI Sit	strict [] Buil re [] Struu [] Object	☐ Public ☐ Private [¥] Both	ΡυΒΙ	Public Acquisition: In Process C Being Considered			X Occupied Yes: Unoccupied X Restricted X Preservation work Unrestricte in progress No									
U	PRESE	PRESENT USE (Check One or More as Appropriate)															
2 2 0	□ C•	pricultural mmercial lucational	mercial Industrial				Park Private Residence Religious			Transportation Comments X Other (<i>specity</i>) U. S. Army Corps of							
S J		ntertainment	<u> </u>	useum	🗌 Scie	-			Engineer								
Z 4. OWNER OF PROPERTY											- -						
			Sta	State of Oregon, by and through Oregon State Highway Div.									TATI				
ш	STREE	T AND NUMBER:	State Highway Building									Ore	ü				
S		DR TOWN:	Sal	em			5	STATE:	Oregon	9731	0	code 41	egon				
5. LOCATION OF LEGAL DESCRIPTION COURTHOUSE, REGISTRY OF DEEDS, ETC:								<u> </u>									
Clatsop County Courthouse											COUNTY						
	CITY C	CITY OR TOWN: Astoria					5	STATE	Oregon 97103 41			code	Clatsop				
	6. REPRESENTATION IN EXISTING SURVEYS TITLE OF SURVEY: Statewide Inventory of Historic Sites and Buildings DATE OF SURVEY: 1970 □ Federal □X State □ County □ Local																
								11. 00									
Depository for survey records: Parks and Recreation Section STREET AND NUMBER:											RY NUMBER						
		DR TOWN:	Ore	gon State H	lighwa	y Divi		TATE:				CODE					
			Sal	em		·			Oregon	9731()	<u>41</u>	1/22/	UNLY DATE			
													Å	<u> </u>			

• • •

7. DESCRIPTION

Ξī

1	(Check One)								
CONDITION	Excellent	Good	X Fair	Deteriorated] Deteriorated 🔲 Ruins 📋 Unexpose				
CONDITION		(Check Or	ie)		(Check One)				
	X Alter	ed	🔲 Unaltered		Moved	🕅 Original Site			

DESCRIBE THE PRESENT AND ORIGINAL (if known) PHYSICAL APPEARANCE

Located at the entrance to the Columbia River, Fort Stevens represents the evolution of military architecture and engineering over a period of 80 years. Its gun emplacements complemented fire power of defense posts, Fort Canby and Fort Columbia, on the North shore of the Columbia in the State of Washington.

The natural setting is one of coastal marshes and dunes with a vegetative cover of beachgrass, salal and alder. The primary features of the site are Battery David Russell, Battery Lewis Clark, the several nearly contiguous emplacements known as the West Batteries (Battery 245, West Battery, Battery Pratt); Battery Elias Smur, Battery Constant Freeman, buildings of the Upper Fort and Soldiers' Cemetery. Of these primary sites, Battery Clark, the Upper Fort area, and Soldiers' Cemetery are not under jurisdiction of the State at the present time. There are in addition to emplacements and buildings of the post, integral structures and sites including base end stations used in triangulation, fire control stations, search light shelters and mine loading rooms.

All guns and most of the metal fittings of the concrete emplacements were taken for scrap after the post was released by the military in 1947. The emplacements have deteriorated in the intervening years of neglect, but they are capable of being cleaned up, stabilized and, where appropriate, restored. Battery Russell is currently in the process of rehabilitation. Guns and mounts of the models installed at Battery Russell are no longer available for the purposes of restoration.

an reacht

EE INSTRUCTIO

z s

UNITED STATES DEPARTMENT OF THE INTERIOR NATIONAL PARK SERVICE

Oregon

COUNTY

INVENTORY - NOMINATION FORM

(Continuation Sheet)

(Number all entries)

FORT STEVENS

2. Location

The original Fort Stevens Military Reservation encompassed all land on the south bank of the Columbia estuary within one and a half miles of the northernmost part of Point Adams. Today, the major portion of the original reserve is owned in fee by the State of Oregon or is leased by the State from the U. S. Army Corps of Engineers. The remainder falls within the Town limits of Hammond and is under a variety of public and private ownerships.

Property nominated to the National Register encompasses ca. 542 acres within secs. 5, 6, 7 and 8, T. 8 N., R. 10 W., of the Willamette Meridian, in Clatsop County, Oregon. The recommended boundary is described as follows:

Beginning at Point Adams on the south bank of the Columbia River in section 6, T. 8 N., R. 10 W., WM, thence southwesterly along the Fort Stevens Military Reservation boundary to the southwest corner of the reservation, thence southeasterly along the southerly reservation boundary to the Swash Lake outlet, thence southwesterly to a point on the south line of section 6 approximately 900 feet west of quarter corner 6/7, thence south 2640 feet to a point which is 900 feet west of the center of section 7, thence southeasterly parallel to the beach approximately 1000', thence east approximately 450' to a point approximately 900 feet south of the center of section 7, thence north to the north quarter corner of section 7, thence east along the section line to the northeast corner of section 7, thence south along the section line approximately 1900' to the town limits line of Hammond, thence east along said town limits line approximately 700', thence north to the section line between 5 and 8, thence east along said section line to its intersection with the northerly town limits line of Hammond, thence northeasterly along said town limits line to the south shore of the Columbia River, thence northwesterly along the river approximately 5750' to the point of beginning.

Clatsop

FOR NPS USE ONLY

DATE

PERIOD (Check One or More as	Appropriate)		
门 Pre-Columbian	16th Century	18th Century	🗙 20th Century
15th Century	17th Century	19th Century	
SPECIFIC DATE(S) (If Applicab	le and Known) [863-]	947	
REAS OF SIGNIFICANCE (Che	eck One or More as Appropri	ate)	e
Abor iginal	Education	Political 201	📋 Urban Planning
Prehistoric	X Engineering	Religion/Phi-	Other (Specify)
Historic	🗋 Industry	losophy	
Agriculture	Invention		
Architecture	Landscape	Sculpture	
Art	Architecture	Social/Human-	
Commerce	Literature	itarian	
Communications	Militory	Theater	
Conservation	Music	Transportation	

STATEMENT OF SIGNIFICANCE

Fort Stevens has the longest history as an active military post of any site within the present borders of Oregon. Named for General Isaac Ingalls Stevens, first governor of Washington Territory, the fort was established by the U. S. Army in 1863, during the War Between the States, as part of a system of defense points at the mouth of the Columbia River. It remained active until 1884. After a hiatus of 14 years, the post was reactivated and used as a training base through the Second World War. The post was briefly involved in action by the enemy on the night of June 21, 1942. Shells fired from a Japanese submarine landed in the vicinity of Battery David Russell. Fort Stevens is believed to be the only military base in the continental United States to have been fired upon by enemy during the Second World War.

The first fortification consisted of an <u>earthwork with gun em-</u> placements. The first permanent buildings were erected near the river, in the area known as Lower Fort, in 1865. None of the early structures remains today. The largest gun in the earthwork was fired for the first time in 1869. It was a 15-inch Rodman which fired a 315-pound shell with a 50-pound charge of mammoth powder. It had a range of 3,840 yards.

Battery David Russell, one of the later concrete emplacements, was completed in August, 1904. It was armed with two 10-inch rifles on disappearing mounts. Typically, the guns fired a 617-pound projectile 16,290 yards with a powder charge of 182 pounds. At the time of its deactivation on December 29, 1944, Battery Russell was believed to have been the Tast installation of its type active in the continental limits of the United States. The battery was named in honor of Brevet Major General David A. Russell, 8th U. S. Infantry, who had been killed in action at Opequon, Virginia, in 1864, during the War Between the States.

President of the United States Rutherford B. Hayes inspected the garrison at Fort Stevens in 1880. Between 1884 and 1898 the post was transferred to the U. S. Army Engineer Department, and it was during this period that construction of the Columbia River south jetty, one of the most extensive river and harbor improvement projects ever undertaken in Oregon, was started.

Return of the Artillery marked the beginning of major post enlargement, including construction of the concrete fortifications. In April, 1898, the first four emplacements of newly constructed West Battery, armed with 10-inch rifles on disappearing carriages, were turned over to the artillery unit. These emplacements were later named Battery Lewis and Battery Walker. Two other emplacements were built on the west end of West (Continued)

9. MAJOR BIBLIOGRAPHICAL REFERENCES	
Prepared for Parks and Recreat Commission by U. S. Department Western Region, San Francisco, Hanft, Marshall, "The Cape Forts: Gua Quarterly, Vol. 65, No. 4 (Dec Lewis, Emanuel Raymond, Seacoast Forti	rdians of the Columbia," <u>Oregon Historical</u> ember 1964), 325-361. <u>fications of the United States: An Intro-</u> D. C.: Smithsonian Institution Press.
-Maps, plans, and specifications, Cartog	raphic Branch, National Archives and s. Service, Washington, D. C.
LATITUDE AND LONGITUDE COORDINATES DEFINING A RECTANGLE LOCATING THE PROPERTY	0 DEFINING THE CENTER POINT OF A PROPERTY
CORNER LATITUDE LONGITUDE	R LATITUDE LONGITUDE
Degrees Minutes Seconds Degrees Minutes Seconds NW 46° 12' 44 " 123° 58' 38 " NE 46° 12' 44 " 123° 56' 58 " SE 46° 11' 23 " 123° 56' 58 " SW 46° 11' 23 " 123° 56' 58 "	Degrees Minutes Seconds Degrees Minutes Seconds
	542 acres
LIST ALL STATES AND COUNTIES FOR PROPERTIES OVER	
STATE: CODE	COUNTY CODE CODE
	12113 · mg· u/6
STATE: CODE	COUNTY: THE CODE
STATE: CODE	COUNTY TUNITY CODE NZ IN
STATE: CODE	
11. FORM PREPARED BY	
Elisabeth Walton, Park I	Historian RUTTON O
ORGANIZATION	DATE -
Oregon State Highway Div	vision June 1971 —
STREET AND NUMBER:	0
State Highway Building	STATE CODE
Salem	Oregon 97310
12. STATE LIAISON OFFICER CERTIFICATION	NATIONAL REGISTER VERIFICATION
As the designated State Liaison Officer for the Na- tional Historic Preservation Act of 1966 (Public Law 89-665), I hereby nominate this property for inclusion in the National Register and certify that it has been evaluated according to the criteria and procedures set forth by the National Park Service. The recommended level of significance of this nomination is: National X State Local Name	I hereby certify that this property is included in the National Register.
Title State Highway Engineer	
Date June 30, 1971	Date SEP 1 3 1971

· ·

Form 10-300a (July 1969) UNITED STATES DEPARTMENT OF THE INTERIOR NATIONAL PARK SERVICE

NATIONAL REGISTER OF HISTORIC PLACES

INVENTORY - NOMINATION FORM

(Continuation Sheet)

STATE	
Oregon	
COUNTY	
Clatsop	
FOR NPS USE ON	LY
ENTRY NUMBER	DATE,
11.9.41.0005	9/22/7/
,, , , , , , , , , , , , , , , , , , ,	-11

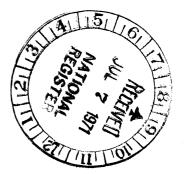
(Number all entries)

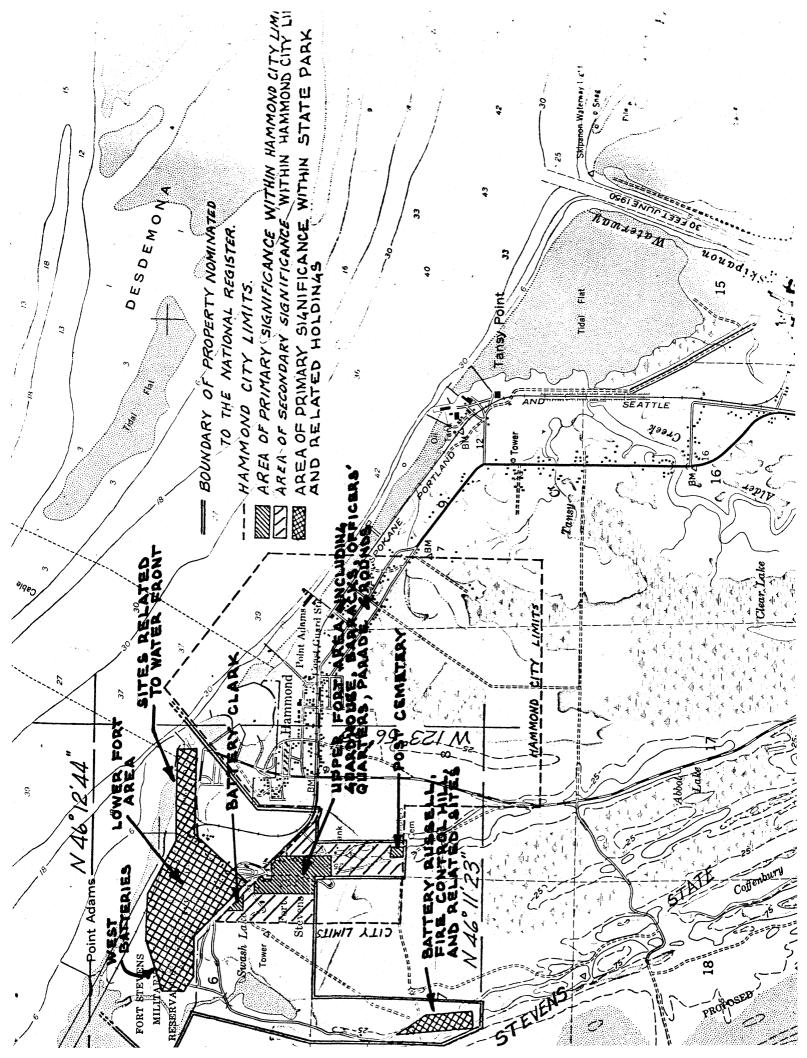
FORT STEVENS

8. Significance (Continued)


Battery. They were activated in June, <u>1900</u> and later named Battery Mishler. In <u>1899</u> Battery Lewis Clark was complete with 12-inch mortars. Two new batteries were built in June, <u>1900</u>. These were Battery Pratt, with 6-inch rifles on disappearing carriages, and Battery Elias Smur, with two 15-pounder rapid-fire guns on balanced pillar mounts. Battery Constant Freeman was constructed late in <u>1900</u> on the site of the old earthwork. It was equipped with two 6-inch rapid-fire guns on pedestal mounts and one 15-pounder rapid-fire gun.

It was around 1900 and shortly thereafter that the buildings and the drill grounds of the Upper Fort area were laid out. Several large residences, the brick guardhouse, barracks and other structures remain today under mixed ownership.









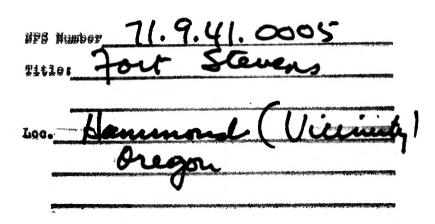





NPS Number 71.9.41.0005 The + Starrens Title:

1-00.





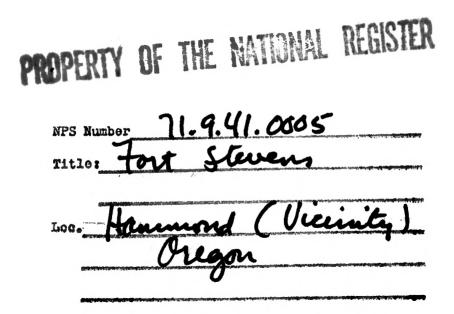



PROPERTY OF THE NATIONAL ADDIT

2mr Stevens

Carlier and a second second







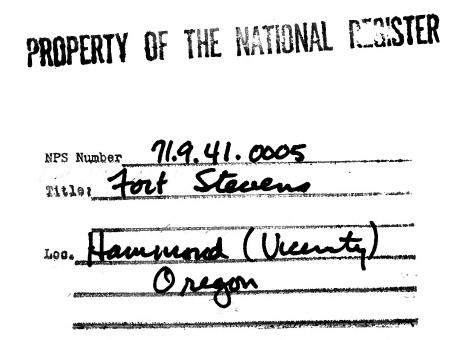


MPS Musiber 71.9.41. 0005 Inst Stevens Titlet Vicenty Loga THE PART NEW PARTY AND AND AND AND ADDRESS AND DECISION AND ADDRESS AND ADDRESS ADDRESS




PROPERTY OF THE NATIONAL REGISTER NPS NUEDOF 71.9.41.0005 21110: -Li) Log.














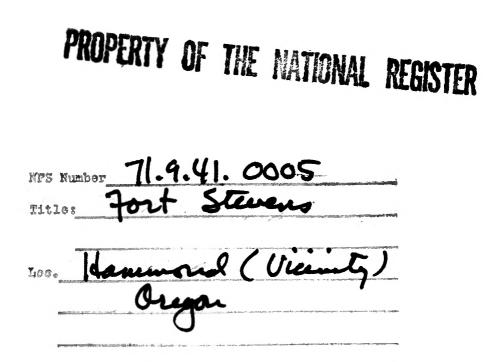






MPS Number 71.9.41.0005 Titles Log







NPS Number 71.9.41.0005 Title: Fort Stevens Cregon Lec.