

United States Department of the Interior

NATIONAL PARK SERVICE 1849 C Street, N.W. Washington, D.C. 20240

The attached property, the McKee Bridge in Jackson County, OREGON, reference number 79002074, and part of the Oregon Covered Bridges Thematic Resource, was listed in the National Register of Historic Places by the Keeper of the National Register on 11/29/1979, as evidenced by the FEDERAL REGISTER/WEEKLY LIST Vol. 45 number 54, notice of Tuesday, March 18, 1980, page 17475. The attached nomination form is a copy of the original documentation provided to the Keeper at the time of listing.

er of the National Register of Historic Places

-Zolo Date

HE'TIC GROUP NOMINATION OF JN COVERED BRIDGES

Bridge Name and NumberMcKee Bri	dge, Index No. 15
CountyJackson	
Stream or River Applegate River	
Location Little Applegate Road,	8 miles S of Ruch
NE뉰 NE뉰 Sec. 5, T.40S.	, R.3W., W.M.
Zone 10 E494053 N466	3580 Ruch Quadrangle
Acreage and Boundary Description	Full width of road right-of-way
for the distance between	abutments and ten feet additional
at either end, containing	g in all approximately 7920 square feet.
Present OwnerJackson County B	oard of Commissioners
Jackson County C	ourthouse
Medford, OR 975	01
Date of Construction 1917	
Description of Bridge	
Length of span	112 feet
Truss type	Howe truss
Cladding	Vertical boards, vertical side walls
Roofing	Shingled gable roof
Decking	Wood

Other salient features Truncated rectangular portal arches. Five irregularly-spaced openings in south side wall above deck. Ribbon openings under eaves and exposed cantilevered buttresses either side wall. Width of roadway: 15'2".


The bridge was closed to traffic in 1956 and restored for pedestrian use in 1965. It overlooks McKee Picnic Ground, a U.S. Forest Service facility. Original contractor was Jason Hartman of Jacksonville. Built on land donated by stage station operator Adelbert McKee, the bridge is among the five oldest covered spans in the state today. It was a half-way point between Jacksonville, to the north, and the Blue Ledge Copper Mine to the south. Relief horses were kept at this location for hauling ore until 1919.

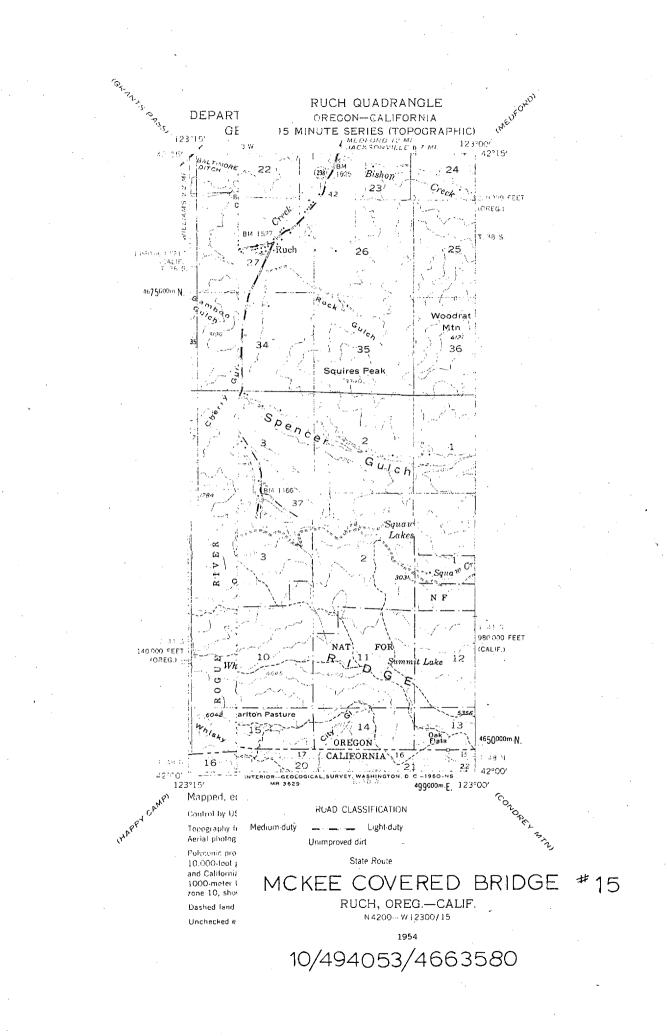
Legal description is included in the appropriate County Road Department right-of-way files and County Deed Records.

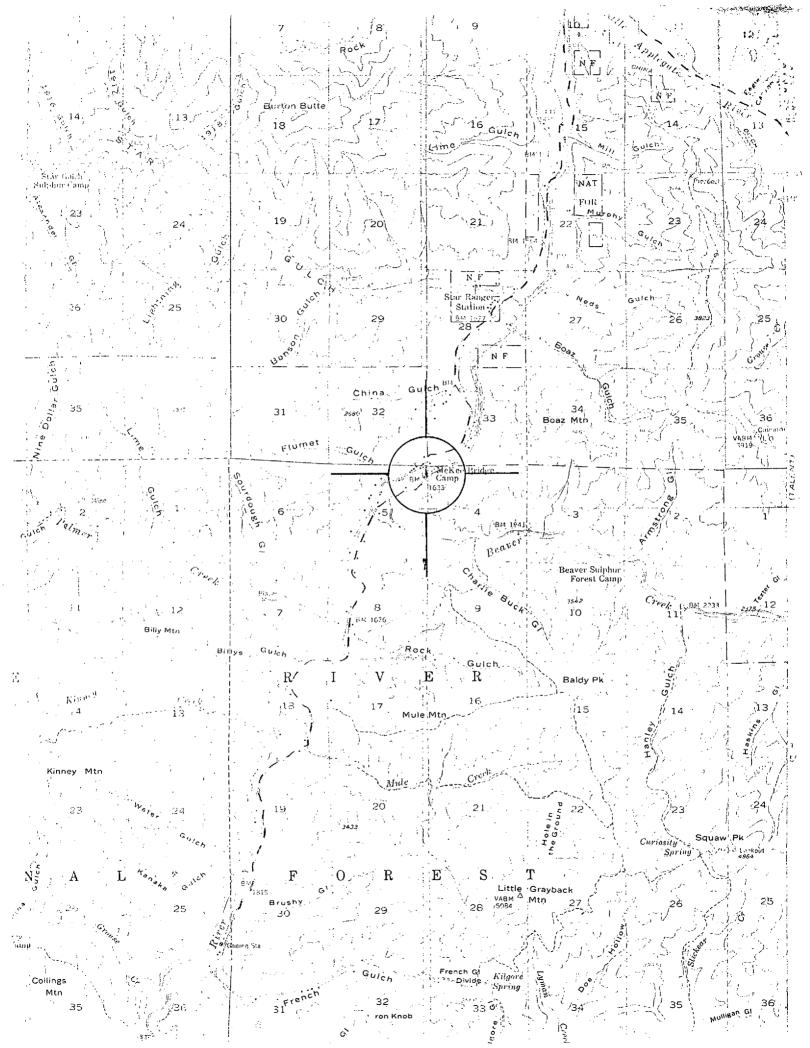
Information based on following sources: Statewide Inventory Form prepared by Stephen Dow Beckham, 1976. Typescript on Oregon Covered Bridges by Nick and Bill Cockrell, 1977.

Bridge Index No. 15 McKee Covered Bridge Vicinity of Ruch Jackson County, Oregon West Elevation

Nick and Bill Cockrell Photo, 1976 751 Piedmont NW Salem, OR 97304







McKee Bridge Stream: Applegate 1. Built: 1917 World Guide No.: 37-15-06

T40S R_ 5_ Truss: Howe Length: 112 feet

1-15

The rustic, well-known covered bridge spanning the Applegate River just eight miles from the California border was built in 1917 by contractor, Jason Hartman on land donated by Adelbert "Deb" McKee. The bridge was used from 1917 to 1956, originally serving the mining and logging traffic.

Lindsay Applegate, for whom the stream is named prospected the area on the way to the mines in California. The discovery of prospercus mines caused a north-south route to be developed in the area. The covered bridge, being half-way between Jacksonville to the north and the Blue Ledge Copper Mine to the south, was used as a rest stop. Relief horses were kept there for hauling ore from the mine until 1919.

In 1956, the bridge was declared unsafe for vehicular traffic. A sign posted on the end of the bridge hails the combined efforts of the Talisman Lodge, Knights of Pythias, the Upper Applegate Grange, and the Jackson County Court in restoration of the roof in 1965, retaining the structure for pedestrain use. The covered span overlooks a park, and visitors can peer through the five windows on the south side.

Features of the McKee Bridge include a Howe truss design, shortened portal weather boarding, flying buttresses, open slit windows at the top of each side, and a shingle roof. To get there: From Medford, travel east on Highway 238 through Jacksonville to Ruch. At Ruch, travel south approximately eight miles on Little Applegate Road to the bridge site.

C rered Bridge Inventory

26. August 1976 Dwight Smith

-17. 14

Name: Makee Covered Bridge

LOCATION: The bridge is located 8.6 miles south of Highway 238 at Ruch. It is within Rogue River Nectional Forest and just off of FAS 15-112.

Nearest Town: Ruch

Ownership: Jackson County (Bridge No. 471)

Boad and Stream: The bridge spans the Applegate River. Bridge is used for pediations only.

Dimen sions: The bridge lies in an east-west direction. a) About 110 feet long b) 1. 20 feet wide (outside edgets outside edge) c) 11 20 feet high (floor to peak of root)

Type Howe Truss :

Year Built and Builder:

Built 1917. Opened to traffic in 1918.

Contractor-J. Hartman

Existing Setting: The bridge enjoys a vory beautiful Setting. The Applegate River runs wide and clear under the bridge. The existend of the bridge has a long approach and a few decideors trues frame the entrance (this is the public entrance side). A steep hillside is on the eastend of the bridge. No approach on the east side. Near the bridge is the Markee Picnic Area Ground, owned and maintained by the Rogue Rive National Forest (U.S.F.S.) The bridge and the rivor serve as Everal points for the picnic ground.

Des cription of Bridge: The bridge is long and graceful. The end portals are diamond-shaped. Only the portal ends of the bridge are freshly-painted (white). The sides of the bridge are weathink grey boards. Exposed buttresses entend from the sides of the bridge. There are no window openings on the north side of the bridge. On the south side our fire window opening, yet there are not evenly spaced. One gets the impression they were cut out often the bridge was designed and built. there is a two-food high opening under the bridge was designed and built. A new roof (stake shingles) has been added recents.

•

Condition:

Several boards one making from the south side of the bridge. Hours have defaced the bridge somewhat by writing /convig nomes and initial. Bridge needs painting on northand south sides. Condition is fair, overall. As montunied providing, pediatuan use only. Baracade provents autor from driving across the bridge.

Status: Heserved by Conty. Signing on west portal of bridge: Make Bridge County Bridge #471 Built 1917 Contractor J. Hartman Opento hattic 1918 1956 declared unsafe for traffic, but retained for prodestriain use for the benefit of resitors to the adjacent pars. The roof was restored in 1965 by Talisman Lodge, Knights of Pythias, the Upper appligate Grange and the Jackson County Court. Deducated October 17, 1965

Significance: Historical

In the center of the entrance to the western approach is a new plaque on a river stone pedestal:

McKee Bridge This buidge was built in 1917 by Jacon Hartman of Jacksonnille. The site was donated by Adelbort "Deb" McKee, a narch owner to the south, whose home had served as a stage station and halfway point between factoonville and the Blue Ledge Copper mine which operated between 1906 and 1919. Bulief houses were Sept There for the six and eight house teams haveling one from the mine, and lodging and board user provided trooders. The bridge, deeland unsafe in 1956, has been maintained by community openpo, and lift for its heateric value and use by publications Applegate Valley Breaternich Committee and Southin Oregon Historical Society

Other covered Bridges in the County:

sibliography

Contects