## NATIONAL REGISTER OF HISTORIC PLACES INVENTORY -- NOMINATION FORM

FOR N	1000									
2.06.92.283.35	10 or 20	2.01	235.38							800 A 68
				9. A A A A A A A A A A A A A A A A A A A	900000					
			JAN	1. A A						
RECEN		(1996) (1996) (1996)	1/1 8			11	OL.			390 (MO)
OF AFR			. 141			17	$n_{1}$		Sec. 20	
8.8.46.99.468	8288		wr 14.			ာမာ	~~			
								Am.	<b>4</b> I	
		11.11.11.11						nu	<b>A</b> 14	No Vie
		8. S. S. S. S. S. S.					20000 844	<b>M</b> 11	<b>4</b> 1	
										111
DATE										
808.908.488	~ ? & *		a 100 - 100						 NY 1886 NY 1	9.79

STATE

**Oregon** 97310

FOR FEDERAL PROPERTIES

#### SEE INSTRUCTIONS IN HOW TO COMPLETE NATIONAL REGISTER FORMS TYPE ALL ENTRIES -- COMPLETE APPLICABLE SECTIONS

# 1 NAME

HISTORIC

CITY, TOWN

Salem

U.S. Post Office and Custom House, Astoria, Oregon

## U.S. Post Office, Astoria, Oregon

## LOCATION

750 Commercia	I Street		NOT FOR PUBLICATI				
CITY, TOWN							
Astoria	<u>NA</u>			CODE			
Oregon	41	CODE	Clatsop	007			
CLASSIFIC	CATION	**************************************					
CATEGORY	OWNERSHIP	STATUS	PR	ESENT USE			
DISTRICT	X_PUBLIC		AGRICULTUR	MUSEUM			
BUILDING(S)	PRIVATE	UNOCCUPIED	COMMERCIAL	PARK			
	ВОТН	WORK IN PROGRESS	EDUCATIONA				
SITE		ACCESSIBLE		NTRELIGIOUS			
овјест Thematic		YES: RESTRICTED					
X Group	BEING CONSIDERED	_XYES: UNRESTRICTED NO	INDUSTRIAL				
REGIONAL HEADQU. U.S. Postal S	ARTERS: ( <i>If applicable)</i> ervice						
STREET & NUMBER							
850 Cherry Av	enue						
CITY, TOWN			STATE				
San Bruno				ornia 94099			
LOCATION	N OF LEGAL DESCR	IPTION					
COURTHOUSE. REGISTRY OF DEEDS	ETC. Clatsop County As	sessor's Office					
STREET & NUMBER	749 Commercial St	reet					
CITY, TOWN	Astoria		state Oregoi	n 97103			
REPRESEN	TATION IN EXIST	ING SURVEYS					
TITLE							
State o	f Oregon Inventory, H	istoric Sites and Bu	lildings				
DATE	1074	· · · · · · · · · · · · · · · · · · ·					
August,	19/4	FEDERAL X_STA	TECOUNTYLO	CAL			
DEPOSITORY FOR	Orogon State History	ic Droconviction Offi					
SURVEY RECORDS	Oregon State Histor	ic preservation Utti	се				



CON	DITION	CHECK ONE	CHECK (	DNE
LEXCELLENT	DETERIORATED	LUNALTERED	LORIGINAL	SITE
GOOD	RUINS	ALTERED	MOVED	DATE <u>NA</u>
FAIR	UNEXPOSED			

DESCRIBE THE PRESENT AND ORIGINAL (IF KNOWN) PHYSICAL APPEARANCE

Underlain by timber pilings, the foundations, basement, and structural walls of the building are constructed of reinforced concrete. Sandstone is used to face the exterior walls. The Astoria Post Office is two stories in height on a raised basement. A hipped roof of red tile terminates behind a balustraded parapet. The front facade is symmetrically arranged and divided into 11 bays: three entry bays flanked on each side by three window bays, all divided by flat fluted pilasters supporting a full entablature, and one window bay in each of the slightly recessed corner wings. The building is well preserved and unaltered from its original construction.

#### Physical Appearance

The foundations, basement, and structural walls of the building are constructed of reinforced concrete. The foundation and footings are constructed over timber pilings driven into the earth beneath the facility. The exterior facades and architectural detailing are faced with cut stone (fine grained granite and sandstone). The roof is a hipped roof with mission style red clay tile on the pitched faces and asphalt composition on the level top surface.

The front (south) and side facades (east and west) are relatively flat with no major architectural projections. The stone facing of the facades is a gray to buff color. The corners of the front and side facades are slightly recessed from the major portion of the facades. The corners consist of flat unadorned surfaces with single windows at the first and second floors (front facade). The windows are double hung and single paned with painted wooden frames. A single paned transom is located above the first floor windows. Stone sills and fluted pilasters frame the windows.

The portion of the front facade projected beyond the corners is defined by fluted pilasters which vertically separate nine first and second floor window/door bays. The ends of the embellished facade are marked by a pair of fluted pilasters, with single fluted pilasters between the bays. The pilasters are capped by corinthian capitals which support a relatively simple carved architrave with flat, unadorned frieze. The same entablature motif extends beyond the end pilasters to the corner, thence to the side facades. "United States Post Office and Custom House" is carved in the stone frieze over the front entrance. Square dentils run along a strip below the cornice. Square modillions hang from the bottom of the cornice which supports a balustraded perpendicular style parapet. The mission style tile roof joins the exterior walls behind the parapet. (The fluted pilasters, topped by Corinthian columns with the balustraded parapet, is reminiscent of the Louis XVI (seize) style of architecture.)

As with the corner windows, the windows between the pilasters are framed only by painted wood inset in the stone faced walls. These windows are paired double hung with single panes. The first floor windows are greater in vertical dimension than the second floor windows (with equivalent horizontal dimensions). Single paned, paired transoms are located above the first floor windows. The tops of the window transoms are in line with the tops of the single paned transoms over the three main entrance doors. An aluminum grill in a grid pattern covers the exterior of the transom. The main vertical and horizontal members of the grill are in a cable motif. The bottom of the grill is decorated in a floral pattern with a wreathed shield in the center.

## NATIONAL REGISTER OF HISTORIC PLACES INVENTORY -- NOMINATION FORM

FOF	I NP	SU	SE O	NLY					
REC	EIV	FO							
				194					
								S. 2	
DA1	re e	NTE	RED		223	81	226		

CONTINUATION SHEET Astoria ITEM NUMBER 7 PAGE 1

The exterior doors are paired and made of cast aluminum. The doors are decorated in a bas relief floral pattern which frames clear plate glass. A flat panel also framed by the same floral pattern is located below the glass. The door jambs are also decorated in a floral pattern. The door head consists of a flat panel then a row of dentils in its upper portion. Bas relief panels of carved stone are located above the doors and windows of the first floor. The panel detailing above the doors consists of eagles flanking a single rosette framed by a wreath enclosed circular panel. A sill course in a foliated running scroll pattern lies along the bottom of the second floor windows. The exterior entry stairs consist of carved stone. Cast iron light standards with spherical milk glass globes flank the entry stairs.

The side facades are identical and of the same architectural style as the front facade. The corners are unadorned and recessed from the major portion of the facade. Five window bays are separated by single fluted pilasters with paired fluted pilasters at the corners of the facade. The window, pilaster, entablature, and parapet details are repetitious of the front facade in detail.

The rear facade consists of the same stone as the front and side facades. With the exception of the cornice and parapet, detailing at the ends of the symmetrical wings, the rear is unadorned. The rear of the building is in a U-shape with the loading ramps projecting beyond the rear building line. Three windows are located on each of the first and second floors of each wing. Single windows flank a paired window on both the first and second floors. The window details are identical to those of the front and side facades.

The interior of the building is substantially in the same form and condition as when it was built. The main lobby and lock box area is constructed with marble columns and floor, original frosted glass, hardwood framing around the glass and inside doors, and complementary cast aluminum inside doors (three), which are highly polished. The basement walls and floors are constructed from the poured concrete foundation elements and in most instances have been painted and have not been plastered.

The second floor area is not remarkable in appearance as it uses the typical marble flooring and kickboards and plain hardwood doors, jams, and framing of that era. There is an unfinished and unoccupied attic (third floor) area which is accessed by the main stairway.



PERIOD	AF	REAS OF SIGNIFICANCE CH	IECK AND JUSTIFY BELOW	
PREHISTORIC 1400-1499 1500-1599 1600-1699 1700-1799 1800-1899 X.1900-	ARCHEOLOGY-PREHISTORIC ARCHEOLOGY-HISTORIC AGRICULTURE XARCHITECTURE XART COMMERCE COMMUNICATIONS	X.COMMUNITY PLANNING CONSERVATION X.ECONOMICS EDUCATION ENGINEERING EXPLORATION/SETTLEMENT INDUSTRY INVENTION	LANDSCAPE ARCHITECTURE LAW LITERATURE MILITARY MUSIC PHILOSOPHY X_POLITICS/GOVERNMENT	RELIGION SCIENCE SCULPTURE SOCIAL/HUMANITARIAN THEATER TRANSPORTATION OTHER (SPECIEY)
SPECIFIC DAT	<sup>ES</sup> 1900 to 1941	BUILDER/ARCH	HITECT See individual	forms

#### STATEMENT OF SIGNIFICANCE

The significance of the property included in this nomination lies in the following areas: architecture, art, community planning, economics, and politics/government. It is important to note that all of the individual properties do not possess every type of significance. The nominated buildings were selected as well crafted and well maintained or notable examples of their style. In one case, the nominated building is significant because of the combination of design era, art, and community setting, although the building is not significant from a strictly architectural point of view.

In smaller communities, the properties were the first federally constructed buildings and the sole representation of the federal presence. Most remain as the only federal building. In some cases, the grouping of the post office and other local governmental buildings created an ensemble which marked the civic core of the community. One of the nominated properties is located on a site that represents a continuum of federal building use dating from the late 1800s.

The nominated properties represent the evolution of federal design philosophy and public building programs as influenced by international design movements and federal funding programs. Essentially, the buildings constructed prior to 1920 represent the first of the comprehensive federal building programs, while those constructed in the 1930s represent the transition of design and construction programs in response to national economic emergency. Depression Era public arts programs are also represented by murals in three of the nominated buildings. In addition to manifesting the ideology of the New Deal, these murals also leave an historical legacy through the portrayal of significant events in the growth of the community. Both the post office buildings and the art completed during the Depression Era exhibit the use of federal construction programs to aid local economies on a nationwide basis.

The following discussion details the areas of significance based on national criteria A, B, and C for local and state levels. These include: (a) architecture; (b) art; (c) politics/government and economics; and (d) community development.

- Architectural Significance Α.
  - 1. Local Level
- Criterion C a.

# 9 MAJOR BIBLIOGRAPHICAL REFERENCES

See continuation sheets.

.

<b>10</b> GEOGRAPHICAL	ΠΑΤΑ			
	PERTY See individu	al nomination/	inventory forms	
*	individual nominat			•
Jee		Ton/ Invencory	TUTINS.	
A ZONE EASTING C Z EASTING		B ZONE EA D		
See individu	al nomination/inve	ntory forms.		
	$\frac{1}{2} = \frac{1}{2} \left[ \frac{1}{2} \left[$			lt q − − −
LIST ALL STATES AN	ND COUNTIES FOR PROPER	TIES OVERLAPPING	STATE OR COUNTY BO	UNDARIES
STATE	CODE	COUNTY		CODE
NA	NA	NA		NA
STATE NA	code NA	county NA		code NA
<b>1</b> FORM PREPARE	DBY		······································	
NAME / TITLE				
H.J. Kolva, Senior	r Associate			
ORGANIZATION	• • • • • • • • • • • • • • • • • • •		DATE	F 1004
Haworth and Ander	son, Inc.			r 5, 1984
			TELEPHONE	
STREET & NUMBER	onuo		(500) 45	8_6219
STREET & NUMBER Hest 705 First Ave City or town	enue	h h	(509) 4 <del>5</del> State	3-6219
West 705 First Av	enue		STATE	3-6219
West 705 First Ave CITY OR TOWN Spokane 2 CERTIFICATION	<b>I OF NOMINATI</b> ATE HISTORIC PRESERVAT		STATE Vashingt	
Hest 705 First Ave CITY OR TOWN Spokane 2 CERTIFICATION ST	<b>I OF NOMINATI</b> ATE HISTORIC PRESERVAT YES <u>X</u> NO	TON OFFICER RECOM	STATE Vashingt	on 99204
Hest 705 First Ave CITY OR TOWN Spokane 2 CERTIFICATION STA	<b>J OF NOMINATI</b> ATE HISTORIC PRESERVAT YES <u>X</u> NO Drder 11593, I hereby nomir	TION OFFICER RECOM	STATE Vashingt IMENDATION NE TATE HISTORIC PRESERVAT e National Register, cen	ON OFFICER SIGNATURE ifying that the State
West 705 First Average   CITY OR TOWN   Spokane   2 CERTIFICATION   STA   In compliance with Executive C   Historic Preservation Officer has	<b>SOF NOMINATI</b> ATE HISTORIC PRESERVAT YES <u>X</u> NO Drder 11593, I hereby nomir as been allowed 90 days in v	TON OFFICER RECOM	STATE Washingt IMENDATION NE TATE HISTORIC PRESERVAT e National Register, cert omination to the State F	ON OFFICER SIGNATURE ifying that the State
Hest 705 First Average	<b>SOF NOMINATI</b> ATE HISTORIC PRESERVAT YES_XNC Drder 11593, I hereby nomir as been allowed 90 days in v valuated level of significance	TON OFFICER RECOM	STATE Washingt IMENDATION NE TATE HISTORIC PRESERVAT e National Register, cert omination to the State F	ON OFFICER SIGNATURE ifying that the State
Hest 705 First Average	<b>SIGNATURE</b>	TON OFFICER RECOM	STATE Washingt	ON 99204 ON OFFICER SIGNATURE ifying that the State Review Board and to
Hest 705 First Average	<b>SOF NOMINATI</b> ATE HISTORIC PRESERVAT YES_XNC Drder 11593, I hereby nomir as been allowed 90 days in v valuated level of significance	TON OFFICER RECOM	STATE Washingt	ON OFFICER SIGNATURE ifying that the State
Hest 705 First Average	ATE HISTORIC PRESERVAT YES_XNC Drder 11593, I hereby nomir as been allowed 90 days in valuated level of significance SIGNATUREA Office of Real	TON OFFICER RECOM	STATE Washingt IMENDATION NE TATE HISTORIC PRESERVAT e National Register, cert omination to the State F StateLoca). DATE 1/4	ON 99204 ON OFFICER SIGNATURE ifying that the State Review Board and to
Hest 705 First Aver CITY OR TOWN Spokane 2 CERTIFICATION ST. In compliance with Executive C Historic Preservation Officer has evaluate its significance. The evaluate its significance. Th	ATE HISTORIC PRESERVAT YES_XNC Drder 11593, I hereby nomir as been allowed 90 days in valuated level of significance SIGNATUREA Office of Real	TION OFFICER RECOM	STATE Washingt IMENDATION NE TATE HISTORIC PRESERVAT e National Register, cert omination to the State F StateLoca). DATE 1/4	ON 99204 ON OFFICER SIGNATURE ifying that the State Review Board and to
Hest 705 First Average   CITY OR TOWN   Spokane   2 CERTIFICATION   STA   In compliance with Executive Officer has evaluate its significance. The eval	NOF NOMINATI ATE HISTORIC PRESERVAT YES_XNO Drder 11593, I hereby nomir as been allowed 90 days in valuated level of significance SIGNATURE Office of Real IS PROPERT IS INCLUDED	TION OFFICER RECOM	STATE Washingt	ON 99204 ON OFFICER SIGNATURE ifying that the State Review Board and to

## NATIONAL REGISTER OF HISTORIC PLACES INVENTORY -- NOMINATION FORM



**CONTINUATION SHEET** Astoria

ITEM NUMBER 8 PAGE 2

#### Local Context

Astoria, with a 1982 population of approximately 9,950, is the county seat of Clatsop County. Astoria is located in the northwest corner of the state on the southern edge of the mouth of the Columbia River. Founded as a fur trading post in 1811 by a party sent west by John Jacob Astor, Astoria was one of the first American settlements on the west coast. Astoria boasts the first post office west of the Rockies, which was founded by John Shiveley, the first postmaster, on March 9, 1847. Astoria developed as a port city with fishing and timber as economic mainstays. Astoria's second post office, and its first federal building, was constructed on the site of the existing post office in 1873.

By 1890 the population of Astoria had grown to 6,184; by 1900 it had reached 8,381. World War I stimulated significant growth in the city and by 1920 the population reached 14,027. Astoria suffered a disastrous fire in 1922 with the destruction of 32 blocks; and although numerous prominent new buildings arose from the ashes, the population declined to 10,349 in 1930. The Depression hit the city hard, particularly the timber industry, and the 1940 population increased to only 10,390. World War II and the tuna fishery stimulated a boom and the population rose to over 15,000 persons. After the war, however, the city again declined. The economy of the city has, over the years, diversified and the public sector employment, retail and wholesale trade, and other services have replaced the once dominant fishing and timber industries.

The Astoria post office is located at the western end of the city's central business district. The Clatsop County Courthouse (1909, Rennaissance style) is located across Commercial Street to the south of the post office, and the National Historiic Register listed Flavel Mansion is located one block further south. The combination of these three buildings forms an ensemble of architecturally and historically significant buildings.

#### Local News Coverage of the Astoria Post Office and Custom House Construction

Construction of the Astoria federal building was reported in the Astorian-Budget between December of 1930 and December of 1932. On December 19, 1930, the paper reported that testing and plans would be completed soon and that construction was expected to begin within about four months. The customs house, which was occupying space in the existing post office building, had been given until January 1, 1931 to find new lodgings. The post office intended to remain in the building until the demolition/construction program forced it to move. The existing post office building was to be demolished and the new federal building erected on the same site. In an article dated December 31, 1930 the <u>Astorian-Budget</u> explained to its readers that the razing of the existing post office building would be included as part of the construction contract as a matter of post office policy, so demolition would not provide local jobs during the winter months.

## NATIONAL REGISTER OF HISTORIC PLACES INVENTORY -- NOMINATION FORM

FOR	NPS	US	E O	SIL Y		20				2 G )		<u> </u>
		2009				신다				200 X		
	8. Ö	18	843		аран. Да 89				80	전문 전	3 Q	
RECE	EIVE	D			Q (?	옷은	신송		201	문란다	849	983) 1
	125	영상		22	<u>9</u> .e	-20						(8) (1)
				281	¥.,		24	822		걸음을	동안	
DAT		TEE	ED				- 13	438		a de la seconda de seconda de la seconda de	- 83	2028

CONTINUATION SHEET Astoria ITEM NUMBER 8 PAGE 3

On May 1st demolition/construction bids were called for and the bids were opened on June 8th. The low bidder was Hall-Baver-Labin, Inc. of Chicago, whose offer was \$211,000 for a terra cotta structure and \$223,400 for a sandstone structure. On June 18th it was announced that demolition work (by R.E. Boatwright of Salem) had actually begun. The paper subsequently noted that of the eight men employed during demolition, none were from Astoria. Oregon's Governor Julius Meier promised that every step would be taken to assure the hiring of local men for further work on the site.

On September 28th the paper reported that the new federal building was to be constructed of brick and sandstone, which would cost \$20,000 more than the original terra cotta bid. An article on October 17th noted that the new brick structure would be reminiscent of work done in 1871 by J.H. Jetters, who was the area's first brick mason, arriving in 1847.


The use of a steam shovel to prepare the site for the building's foundations failed, and it was necessary to blast the foundations with dynamite. On October 20th the <u>Astorian-Budget</u> reported that the Gilpin Construction Company would drive 400 pilings. The completion of the excavation and footings was announced on December 3rd and the December 30th issue reported that the pile driving was finished.

In January of 1932 work was delayed while the steel for the foundation was in transit. On February 9th the paper ran an article stating that Senator Steiwer had announced that the selection of the stone for the new federal building would be up to the contractor and that it would be either Wilkinson or Columbia sandstone. The Chamber of Commerce objected that Columbia sandstone would be too porous for use in the federal building. It was anticipated at this time that the concrete would be poured soon.

On March 7th the <u>Astorian-Budget</u> reported a controversy surrounding the issue of the hiring of local labor. The contractor claimed he was hiring local labor, but local doubts persisted. On April 26th the paper reported that the federal building work was slightly behind schedule but that the first floor walls were then being poured; steel for the floor slab would be placed when the walls were completed.

In mid-July the stone contractors defaulted on their contract and on July 16th the <u>Astoria-Budget</u> announced that "the stone fight is on again." On September 7th the paper reported that the federal building contract would be awarded soon and that the job would be rushed. Indiana limestone was reported to be the stone selected for use. On November 23rd it was announced that L.H. Hoffman of Portland would finish the job and that 16 men had been put to work the previous day for that purpose. The stone was then enroute and was expected within 10 days; the first carlot of stone arrived on December 2nd. Icy weather caused a brief delay, and a change in the cornerstone in the middle of December caused another. But by December 24th, the paper announced that the cornerstone ceremony would be held December 27th at 2 p.m.

## NATIONAL REGISTER OF HISTORIC PLACES INVENTORY -- NOMINATION FORM




CONTINUATION SHEET Astoria ITEM NUMBER 8 PAGE 4

On December 28th the paper reported that a crowd of more than 200 people gathered for the cornerstone ceremony. The Reverend D.J. Ferguson spoke about the history of Astoria, and a variety of documents were placed in a copper box to be secured behind the new federal building's cornerstone.

A January 4, 1933 article reported a delay in construction caused by the mortar. Senator Steiwer requested immediate action in solving the problem in order that the 30 to 40 men working on the job not be thrown out of work. The issue of February 27th included a sketch of the nearly completed federal building. An article discussed the "strong Greco-Roman influence" which was "... commonly refined to an American Post Office architecture. While the design lacks originality it is most substantial in design and structure." The end of August brought the opening of the new post office. Several articles anticipated the opening and finally, on August 21, 1933, the Astoria Post Office was open for business.

## NATIONAL REGISTER OF HISTORIC PLACES INVENTORY -- NOMINATION FORM



CONTINUATION SHEET Cover Document ITEM NUMBER 9 PAGE 3

- U.S. Government Publications
- 1. General Services Administration, <u>Inventory of Murals in Post Office Buildings</u>, unpublished manuscript, 1948. Available from General Services Administration, National Register, and USPS Office of Real Estate.
- 2. U.S. Post Office Department (Postal Service), <u>Annual Reports of the Postmaster</u> <u>General, 1849-1880, 1900-1940</u>.
- 3. U.S. Postal Service, <u>History of the U.S. Postal Service</u>, <u>1775-1982</u>, Publication No. 100, April 1983, Washington, D.C.
- 4. <u>Annual Report of the Supervising Architect of the Treasury Department</u>, Fiscal Year 1908-1917.
- 5. Treasury Department, <u>Digest of Appropriations</u>, Washington, D.C.: Government Printing Office, 1926-1939.
- 6. Public Buildings Omnibus Act of 1902, <u>Statutes at Large of the United States of</u> America, Vol. 32, p. 310.
- 7. Public Buildings Omnibus Act of 1908, Ibid., Vol. 32, pp. 310-327
- 8. Public Buildings Act of May 25, 1926, December 1925 to March 1927, Vol. 44, pp. 630-635.
- 9. Federal Employment Stabilization Act of February 11, 1931, <u>Ibid.</u>, Vol. 46, pp. 1085-1087.
- 10. National Industrial Recovery Act of 1933, Ibid., Vol. 48, p. 195.
- 11. Emergency Appropriation Act, Fiscal Year 1935, Ibid., Vol. 38, pp. 1061-1062.
- 12. Federal Public Buildings Appropriation Act of 1938, Ibid., Vol. 52, p. 818.
- 13. Reorganization Plan No. I, Ibid., Vol. 53, p. 1427.

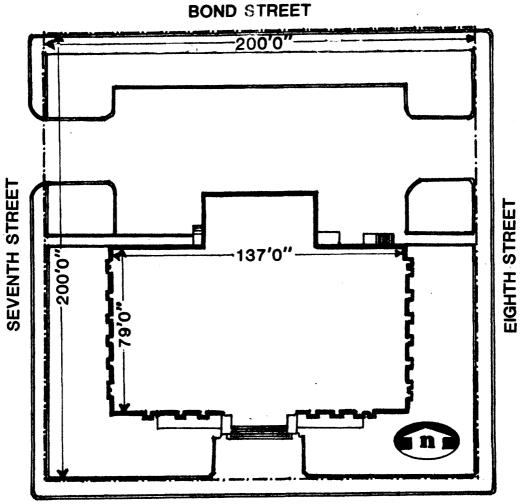
FOR NPS USE ONLY

RECEIVED

### DATE ENTERED

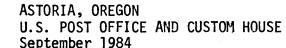
NATIONAL REGISTER OF HISTORIC PLACES **INVENTORY -- NOMINATION FORM** 

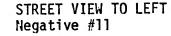
10 5 Astoria **ITEM NUMBER** PAGE CONTINUATION SHEET



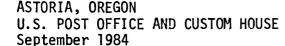
## COMMERCIAL STREET

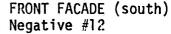














U.S. POST OFFICE AND CUSTOM HOUSE September 1984

ASTORIA, OREGON

STREET VIEW TO RIGHT Negative #13