United States Department of the Interior National Park Service

National Register of Historic Places Inventory—Nomination Form

For NPS use only
received FEB 2 2 1984
date entered

See instructions in *How to Complete National Register Forms*Type all entries—complete applicable sections

Category Ownership	Type	all entries	-complete appl	icable sec	tions					
2. Location Same 2. Location Street & number 683 De Street M/Avicinity of First Congressional District State Oregon code 41 county Clatsop code 007 3. Classification Category Generable Aprile Aprile Comparison of Code 007 3. Classification Category Generable Aprile Aprile General Description object M/A in process Deling considered Description of M/A in process Deling considered Description 4. Owner of Property Carbo Aprile Acquisition New York In process Deling considered Description On Description O	1.	Nam	e							
2. Location Street & number 683 D Street N/Avicinity of First Congressional District State Oregon code 41 county Clatsop code 007 3. Classification Category district X buildings X buildings X buildings X brivate Doth Doth	histor	ic	Latourette	. Charle	s David. Hous	e				
Accessible and a street & number object N/A incidence of the county of the control of the county of	and/o	r common								
Category Ownership Status Present Use agriculture museum concepted commercial park structure both work in process A yes: restricted pelipic pelipic pelipic pelipic pelipic pelipic politic; town William Rosasco Well's 1330 NW 10th, Corvallis, Oregon 97201 Street & number Catolon of Legal Description Recorders Office, Clatsop County Courthouse Deed Records, Vol. 424, Page 841 Street & number Clatsop County Courthouse Po Box 177 Sity, town Astoria State county K learner of Gearhart Oregon Comprehensive Plan has this property been determined eligible? yes A new Morgan Ryan and Associates - City of Gearhart, OR learner of Gearhart City Hall	2.	Loca				• · · · · · · · · · · · · · · · · · · ·				
Category Ownership Status — griculture — museum — griculture — park — voccupied — griculture — voccupied — griculture — voccupied — educational park — voccupied — educa	street	& number	683 D St	reet				N/Anot	for publi	cation
3. Classification Category Ownership Status	city, to	own	Gearhart		N/A vicinity of	· Fi	irst Congress	ional	Distri	ct
Category Ownership Status Present Use Accupied agriculture public Accupied unoccupied commercial park private residence site Public Acquisition N/A in process being considered peing considered peing considered unoccupied entertainment religious scientific industrial transportation on military other: 4. Owner of Property 4. Owner of Property Accessible entertainment religious scientific industrial transportation on military other: 4. Owner of Property Accessible entertainment religious scientific industrial transportation on military other: 4. Owner of Property Accessible entertainment religious scientific industrial transportation other: 4. Owner of Property Accessible entertainment religious scientific industrial transportation other: 4. Owner of Property Accessible entertainment religious scientific industrial transportation other: 4. Owner of Property Accessible entertainment religious scientific industrial transportation other: 4. Owner of Property Accessible entertainment religious entertainment religious scientific industrial transportation other: 4. Owner of Property Accessible entertainment religious entertainment entertainment entertainment religious entertainment	state		Oregon	code	41 cou	inty C1	latsop		code	007
district	3.	Clas	sificatio	n		,				
Street & number Carole Latourette Wells 2827 NE 24th, Portland, Oregon 97212 Street & number Carole Latourette Wells 3630 SW Dosch Road, Portland, Oregon 97201 William Rosasco Wells 1330 NW 10th, Corvallis, Oregon 97330 State Street & number Clatson of Legal Description Recorders Office, Clatsop County Courthouse Deed Records, Vol. 424, Page 841 Street & number Clatsop County Courthouse PO Box 177 Sity, town Astoria State Oregon 97103 6. Representation in Existing Surveys Morgan Ryan and Associates - City of Gearhart, OR Morgan Ryan and Associates - City of Gearhart, OR Morgan Ryan and Associates - City of Gearhart, OR Morgan Ryan and Associates - City Hall Mepository for survey records Gearhart City Hall	d _X b s s	listrict uilding(s) tructure ite	public _X private both Public Acquisit N∕A in process	ion .	_X_ occupied unoccupied work in progre Accessible _X_ yes: restricted yes: unrestric	ess	agriculture commercial educational entertainment government industrial	—— I	park private re religious scientific transport	;
Street & number Carole Latourette Wells 2827 NE 24th, Portland, Oregon 97212 Street & number Carole Latourette Wells 3630 SW Dosch Road, Portland, Oregon 97201 William Rosasco Wells 1330 NW 10th, Corvallis, Oregon 97330 State Street & number Clatson of Legal Description Recorders Office, Clatsop County Courthouse Deed Records, Vol. 424, Page 841 Street & number Clatsop County Courthouse PO Box 177 Sity, town Astoria State Oregon 97103 6. Representation in Existing Surveys Morgan Ryan and Associates - City of Gearhart, OR Morgan Ryan and Associates - City of Gearhart, OR Morgan Ryan and Associates - City of Gearhart, OR Morgan Ryan and Associates - City Hall Mepository for survey records Gearhart City Hall	4.	Own	er of Pro	pert	Y					
William Rosasco Wells 1330 NW 10th, Corvallis, Oregon 97330 State 97330 State 97330 Location of Legal Description Recorders Office, Clatsop County Courthouse Deed Records, Vol. 424, Page 841 Street & number Clatsop County Courthouse PO Box 177 Sity, town Astoria state Oregon 97103 B. Representation in Existing Surveys (Goals and Policies, page 2) Morgan Ryan and Associates - City of Gearhart, OR Morgan Ryan and Associates - City of Gearhart, OR Morgan Ryan and Associates - City of Gearhart, OR Meleository for survey records Gearhart City Hall	name		1						07004	
Recorders Office, Clatsop County Courthouse Deed Records, Vol. 424, Page 841 Street & number Clatsop County Courthouse PO Box 177 Sity, town Astoria state Oregon 97103 6. Representation in Existing Surveys Ittle Gearhart Oregon Comprehensive Plan has this property been determined eligible?yesX_negety	street	& number							9/201	
Recorders Office, Clatsop County Courthouse Deed Records, Vol. 424, Page 841 Street & number Clatsop County Courthouse PO Box 177 Sity, town Astoria state Oregon 97103 6. Representation in Existing Surveys (Goals and Policies, page 2) (Goals and Policies, page 2) (Horgan Ryan and Associates - City of Gearhart, OR (State November, 1979 federal state county X local Representation in Existing Survey (Goals and Policies, page 2) (Goals and Policies, page 2) (Horgan Ryan and Associates - City of Gearhart, OR federal state county X local Repository for survey records Gearhart City Hall							state			
Betreet & number Clatsop County Courthouse PO Box 177 Bity, town Astoria State Oregon 97103 B. Representation in Existing Surveys Itle Gearhart Oregon Comprehensive Plan has this property been determined eligible?yesX_net Morgan Ryan and Associates - City of Gearhart, OR	<u>5.</u>	Loca	ition of i					<u>-</u>		· · · · · · · · · · · · · · · · · · ·
State Oregon 97103 6. Representation in Existing Surveys (Goals and Policies, page 2) (Has this property been determined eligible?yesX_notermined property for survey records	courth	ouse, regis	stry of deeds, etc.					house		
6. Representation in Existing Surveys (Goals and Policies, page 2) (Has this property been determined eligible?yesX_new Morgan Ryan and Associates - City of Gearhart, ORfederal state countyX_local Mepository for survey records	street	& number	Clatsop Cou	unty Cour	thouse PO	Box 177		- 		
6. Representation in Existing Surveys (Goals and Policies, page 2) (Has this property been determined eligible?yesX_notermined property been determined eligible?yesX_notermined eligible el	city, to	own	Astoria				state	0regor	97103	;
Morgan Ryan and Associates - City of Gearhart, OR Accordance	6.	Repr	esentat	ion in	Existin	g Surv				
Morgan Ryan and Associates - City of Gearhart, OR Mate November, 1979federalstatecounty _X_local Mepository for survey records Gearhart City Hall	title	Gearhart	t Oregon Compr	ehensive	(Goa Plan has thi	ls and Po	licies, page	2) ligible?	yes	x _X no
	date			ciates -		nart, OR				
	depos	itory for su	rvey records	Gearhart	City Hall					
		- <u></u>			V		state	Oregon	97318	

7. Description

Condition		Check one	Check one			
excellent _X_ good	deteriorated	unaltered _X_ altered	_X_ original s moved	site date	N/A	
fair	unexposed			•	•	

Describe the present and original (if known) physical appearance

The Charles David Latourette House, erected in 1892, was the first house built in Gearhart, Oregon, an area which developed into a favorite vacation compound for many Portlanders. Designed in a modest Queen Anne style by an unknown architect/builder, the house retains integrity of material and setting.

The Latourette House was a part of the original "Gearhart Park" platted in 1890 on a portion of pioneer Philip Gearhart's Donation Land Claim two miles north of Seaside across the Necanicum River. The fear of storms and the significantly flat terrain caused most of the early building to take place in this area. Eventually, it became known as "the meadow."

It is located in Block 10 on Lots 14 and 16, further described as Township 6N, Range 10W, Section 10BC, Tax Lot 4200. Tax Lot 4200 is two lots combined for a total size of 95' x 100'. The house also abuts what is known as the Ridge Path along the east property line. The Ridge Path is a portion of the Gearhart Park plat designated as a 25' wide foot path running in a north-south direction through the heart of Gearhart. There are two additional historic homes adjoining the Ridge Path within 75' of the Latourette House, the Wills House and the Brougher House.

The Ridge Path and its surrounding neighborhood creates a unique and special landscape in Gearhart. The path runs along a north-south ridge between the Pacific Ocean and the Neacoxie Creek for about seven blocks. The earliest homes were built along the path, an area which offered some protection from the often severe winter storms from the south. This part of Gearhart is heavily wooded with tall Fir, Spruce, Western Hemlock and Shore Pine and thick underbrush. The path is recognized as a recreational asset and as a portion of the Oregon Coast Trail.

The city is committed to the retention and maintenance of the trail. Nearby Neacoxie Creek is also an area with a high concentration of wildlife and is one of the most important habitats in the city.

The Latourette House in the meadow adjoins the quiet and wooded Ridge Path area to the east and looks west to the Pacific Ocean over the community of Gearhart. Sheltered somewhat from the strong winter winds and the unstable dunes on the shore, this first house in Gearhart, built in 1892 still stands.

House Plan and Alterations

The Latourette House is a two and one-half story residence that measures 2500 sq. ft. It includes a living room, dining room, kitchen, bedroom, full bathroom and a utility room on the first floor; three bedrooms, two full bathrooms and a sleeping porch on the second floor; and an attic with two rooms. The house stands on concrete blocks for its foundation. Original wall construction inside is tongue-and-groove boards. The attic reveals the original 2" x 4" fir framing and the original brick fireplace. The roof was originally shingled, which is exposed in the attic. The roof is now of composition shingles to achieve a longer life.

United States Department of the Interior Heritage Conservation and Recreation Service

National Register of Historic Places Inventory—Nomination Form

For HCRS use only received date entered

Continuation sheet

LATOURETTE, CHARLES DAVIDITEM number

7

Page

2

DESCRIPTION

Exterior

The plan is a modified T-shape. Double-hung, one-over-one windows of differing dimensions are dispersed on the shingled elevations. The three intersecting gables are moderately pitched and embellished with simple sawn and turned ornament on the ends. A two-story porch once covered three sides of the entrance gable. In the 1930s, John R. and Sally Latourette enclosed a portion of the first floor porch in order to enlarge the living and dining rooms. Original paired double-hung sash were attached to the west end, while multi-paned fixed windows were added to the south. A sawn frieze on the second floor is echoed in the design of the balustrades, one of which has been shingled. Turned posts support the porch structure. A small portion of the second floor porch was enclosed on both the north and south sides to add a bathroom and a closet to the master bedroom.

The wood shed on the east side of the house was enclosed and converted into a bedroom and a utility room downstairs and a sleeping porch on the second floor.

Finally, the lap siding on the entire exterior of the house was covered with shingels, so characteristic of most of the summer homes in Gearhart. The shingles are of wood.

Interior

Salient features inside the Latourette House include the tongue-and-groove walls, the two fireplaces, the double-hung windows, the relatively high ceilings on the second floor and the well lit attic due to the three gables on the third floor.

Interior alterations include enlarging the dining and living rooms and increasing the amount of window coverage as mentioned previously. This work was done in the 1930s by John and Sally Clay Latourette. At the same time the stairway upstairs was relocated due to the new dining room layout.

The kitchen was remodeled and expanded into the new dining room, either in the late 1930s or the early 1940s.

In summary, the significant alterations to the house were done to enlarge the interior living spaces, as the house was used for vacations and summer visits always involving lots of family members. Additionally, throughout the years there have been many new roofs, trim paint, replaced porch floors, improvements to the foundation, new bathroom and kitchen floors, new interior paint, a new back door and minor improvements.

8. Significance

Period prehistoric 1400–1499 1500–1599 1600–1799 X 1800–1899 1900–	Areas of Significance—C — archeology-prehistoric — agriculture — X architecture — art — commerce — communications		landscape architecture law literature military music philosophy politics/government	e religion science sculpture social/ humanitarian theater transportation other (specify)
Specific dates	1892	Builder/Architect	Unknown	

Statement of Significance (in one paragraph)

The Charles David Latourette House is significant to the city of Gearhart as its first permanent residence. It is also significant for its association with Mr. C. D. Latourette, former mayor of Oregon City. We feel the property is eligible under criteria "b" and "c".

Constructed in 1892, the house was built on a part of the original "Gearhart Park" plat in an area known as "the meadow." Fear of storms caused early inhabitants of this resort community to locate away from the beach, which today comprises the most desirable acreage. The equally historic Ridge Path abuts the Latourette House and was set aside historically for beach access from the more sheltered inland conclave of buildings.

Accessibility by train from Portland provided the spark which flamed into a proliferation of vacation and second homes for prominent Oregonians in Gearhart and other coastal resort towns. One of these was James Sykes Reed. An early city librarian, he also established one of Oregon's first insurance companies.

James S. Reed married Mary Cargill and came to Oregon in 1869. His mother Anna came from England and was very involved in church affairs. James was schooled in Washington, D. C. He and Mary had a son named Medford Reed who was interviewed by the Oregon Historical Society in 1976. During the interview, Medford spoke of the Gearhart beach house in detail, especially remembering the porches, the upstairs and the Ridge Path. During their ownership of the house, the Reed's would leave Portland for the cottage as soon as school ended and remain there all summer. Medford said he would put his bathing suit on when they arrived and didn't take it off until the fall. He also referred to the unstable ridge of dunes on the ocean. When he first went there no one ever thought of building where the wind blew so hard. Finally someone had some sod brought in to hold the sand and proceeded to build the first house up there. From then on everyone built on the ridge overlooking the ocean, known today as Ocean Avenue (aka Gin Ridge).

From the mid 1920s, the house has been associated with C. D. Latourette, successful attorney and former two-term mayor of Oregon City. He was born in St. Louis, Missouri and moved to Fentonville, Michigan at age five. He received an LL.B degree from Michigan State University at Ann Arbor in 1878.

A college friend, John Magers, was from Oregon and thus encouraged Charles David Latourette to look at the West "to hang his single." He was intrigued about this possibility as he knew other family members were in the west. So in 1879, following graduation, he explored the Corvallis area but selected Oregon City, probably with the aid of his close friend and Uncle Lyman D. C. Latourette. Several years later it was Lyman D. C. Latourette's son, Dewitt Clinton Latourette, who joined his cousin C. D. Latourette and established the law partnership to be known as C. D. and D. C. Latourette.

9. Major Bibliographical References

See attached Bibliography

10	Geograf	hical Data			
		phical Data			
	e of nominated propengie name <u>Gearha</u>			Quadrang	gle scale 1:24000
UTM Ref	ferences				
A 1 0 Zone		5 ₁ 0 9 ₁ 6 5 ₁ 8 ₁ 5 Northing	B Zone	Easting	Northing
c L			D		
E	!		F		
G L			н		
	-	tion and justification , Township 6 N, Ran	ge 10 W, Gearha	rt, Clatsop C	o., Oregon
List all	states and count	ies for properties over	apping state or co	ounty boundaries	3
state	None	code	county		code
state	None	code	county		code
11.		epared By			
name/titl	Wendy	Latourette Wells Latourette Wells			
organiza	ition Owners		da	ite	
street &	number 2728 N	E 24th & 3630 SW Do	sch Road te	lephone 288-20	140 and 295-2777
city or to	own Portla	nd	st	ate Oregon	
12.	State Hi	storic Pres	ervation (Officer C	ertification
The eval	uated significance o	of this property within the	state is:		
	næional	state	_X_local _		
665), I he	ereby nominate this	oric Preservation Officer to property for inclusion in to procedures set forth by the	he National Flegister/	and certify that it h	ct of 1966 (Public Law 89– as been evaluated
State His	storic Preservation (Officer signature		Hum m-	
title	Deputy State	Historic Preservat	ion Officer	date	2/16/84.
144	IPS use only	s property is included in t		The second secon	3/22/81
Keep	er of the National R				
) Attes	to			date	
Chief	of Registration		Anna San	least to the second	

United States Department of the Interior Heritage Conservation and Recreation Service

National Register of Historic Places Inventory—Nomination Form

For MCRS use only date entered

Continuation sheet LATOURETTE, CHARLES DAVID

item number

8

2 **Page**

D. C. Latourette was the father of Kenneth Scott Latourette, the internationally recognized authority and author on far eastern Asian history and religions.

The third member of these first generation lawyers was Lyman Ezra Latourette. He received his LL.B from Columbia University in 1899 and was admitted to the Oregon Bar the same year. He served as Deputy City Attorney for the City of Portland from 1910 to 1938 and in 1938 became the City Attorney for Portland.

In 1888, C. D. and D. C. Latourette erected the Commercial Bank of Commerce in Oregon City, Oregon, and in 1907, after purchasing the stock of Henry Failing, who was an interested shareholder in the bank, the bank was renamed the First National Bank of Oregon City and later became a chain of the First National Bank of Oregon

The second generation of lawyers in the Latourette family were all sons of C. D. Latourette. The oldest of the sons was Mortimer Latourette, who practiced a very short period of time and was the president of the First National Bank of Oregon City. He was also a successful farmer. It has been rumored that Mortimer Latourette became very disgusted after losing his first case and while en route from the courthouse to his law office, tossed his lawbook into the Willamette River and forever guit the pratice of law.


Howard Latourette was the second of C. D.'s sons and received his LL.B. in 1905 from the University of Oregon. Howard was quite active in Oregon politics and served as Speaker of the Oregon House of Representatives.

John Randolph Latourette was the third son to enter the practice of law. He received his LL.B. from Columbia University in New York in 1910. He later joined his brother, Howard, in the firm of Latourette and Latourette, and practiced in the City of Portland. He also was a member of the House of Representatives and was very instrumental in the passage of the Oregon Workmen's Compensation Bill in 1913.

The fourth son in the second generation of practicing Latourettes was Earl Cornelius Latourette, better known as "Sap." When he died he was the Chief Justice of the Oregon Supreme Court, and was widely known for his sense of humor and brief legal opinions.

John Randolph Latourette's son, John Randolph II, was the only member of the third generation and is still an active member of the Oregon Bar. He still maintains a law office in Portland, Oregon, but most of his time is spent in Santa Barbara, California, where he resides and has various business interests. United States Department of the Interior Heritage Conservation and Recreation Service

National Register of Historic Places Inventory—Nomination Form



Continuation sheet LATOURETTE, CHARLES DAVID

Item number

8


Page

3

Charles David Latourette was the first of the family to own the Gearhart residence. He eventually gave the house to two of his four sons, Earl C. and John R. The latter eventually gained full ownership of the house by a toss of the coin with his brother. John's wife, Sally Clay, was a direct descendent of Henry Clay, the well known politician in American history. John was born in Oregon in 1884 and attended the University of Oregon Law School. John gave the cottage to his daughter Carole Latourette Wells who later granted the house to her three children, Wendy, Carole and William Jr.

United States Department of the Interior Heritage Conservation and Recreation Service

National Register of Historic Places Inventory—Nomination Form



Continuation sheet LATOURETTE, CHARLES DAVID

Item number

g

Page

1

Blumenson, John. <u>Identifying American Architecture</u>. American Association for State and Local History, Nashville, 1977.

Eminent Judges and Lawyers of the Northwest, 1843-1955.

Lockley, Fred. History of the Columbia River Valley from The Dalles to the Sea.

Morgan, Ryan Associates, <u>Gearhart Oregon Comprehensive Plan</u>, City Hall, Gearhart, Oregon.

Oregon Historical Society Pioneer Files.

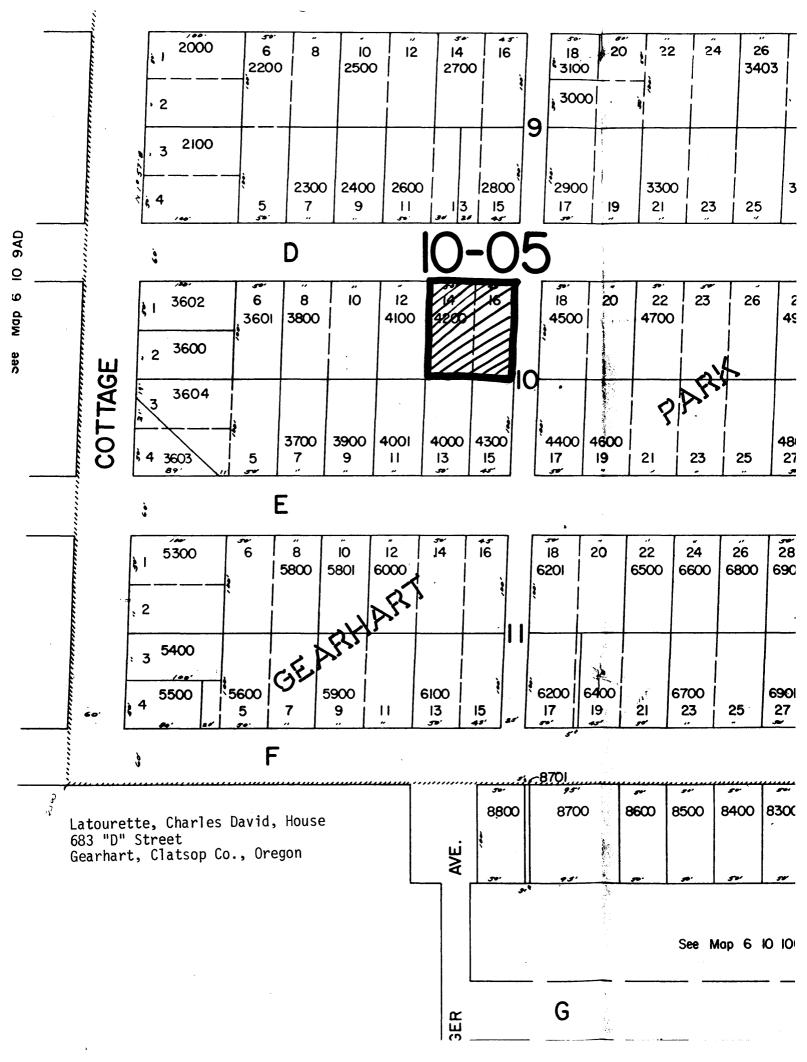
Oregon Historical Society Biography Files.

Oregon Historical Society Cassette 92 R352D, 1976.

Oregon Historical Society Scrapbooks.

Seaside Signal, 4-9-79.

Vaughn, Thomas and Ferriday, Virginia Guest, <u>Space</u>, <u>Style</u>, <u>and Structure</u>: Building in Northwest America. Oregon Historical Society, 1974.





Latourette, Charles David House 683 "D" Street Gearhart, Clatsop County, Oregon 1 of 6

Southwest Elevation, 1983 Carole Wells photo 3630 SWDosch Rd. Portland, Oregon 97201



Latourette, Charles David House 683 "D" Street Gearhart, Clatsop County, Oregon 2 of 6

West (front) Elevation, 1983 Carole Wells photo 3630 SW Dosch Rd. Portland, Oregon 97201



Latourette, Charles David House 683 "D" Street Gearhart, Clatsop County, Oregon 3 of 6

Southwest Elevation, 1983 Carole Wells photo 3630 SW Dosch Rd. Portland, Oregon 97201



Latourette, Charles David House 683 "D" Street Gearhart, Clatsop County, Oregon 4 of 6

South Elevation, 1983 Carole Wells photo 3630 SW Dosch Rd.

3630 SW Dosch Rd. Portland, Oregon 97201



Latourette, Charles David House 683 "D" street Gearhart, Clatsop County, Oregon 5 of 6

East (rear) Elevation, 1983 Carole Wells photo 3630 SW Dosch Rd.

Portland, Oregon 97201



Latourette, Charles David House 683 "D" street Gearhart, Clatsop County, Oregon 6 of 6

North Elevation, 1983 Carole Wells photo 3630 SW Dosch Rd. Portland, Oregon 97201